Commercial Premises - FOR SALE or TO LET

The Old School, Thetford Road, Ixworth, Bury St. Edmunds, Suffolk, IP31 2EU

Merrifields



Size: 2,760 Sq Ft

Old School located in Ixworth village

Open plan storage and display areas

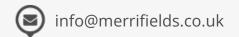
Rear parking and expansion plot

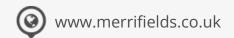
Suitable for commercial, recreation, community and other uses STPP

Available For Sale or To Let on terms to be agreed









Description

The Old School is located on Thetford Road in Ixworth. The premises were previously a School but have more recently been used as an Antiques Dealers for many years. The premises include open plan antique storage and display areas, Offices, Kitchen and WC's and a rear workshop. Externally there is a parking area.

Accommodation

The property has been measured to produce the following approximate Gross Internal Areas:

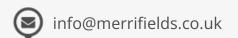
	Total	256.4 Sq M	2,760 Sq Ft
--	-------	------------	-------------













Availability

The property is available FOR SALE or TO LET freehold immediately subject to agreeing access arrangements, planning for any proposed use and landlords works.

Rent

£32,500 per annum exc.

Price

Guide Price of £375,000 exc.

VAT

Option to tax to be confirmed, all prices, premiums and rents etc. are quoted exclusive of VAT at the prevailing rate.

Business Rates

The rateable value is £17,250 (2023).

Costs

Each party will bear their own legal costs.

Use & Planning

The premises have most recently been used as an Antiques Showroom. The premises may be suitable for commercial, recreation, community and other uses STPP. Interested parties should make their own enquiries to the local planning authority for their proposed use. An overage clause would be included for any future residential use.

EPC

EPC to be confirmed.

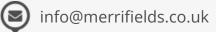


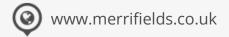












Commercial Premises - FOR SALE or TO LET

The Old School, Thetford Road, Ixworth, Bury St. Edmunds, Suffolk, IP31 2EU

Coney Weston Chalk Ixworth Surgery Peddars Close Fakenham Magna RAF Honington Bowbeck Sapiston Honington Lonafield Green Stanton Chare Woodside View Bardwell ittle Stanton rmere Upthorpe Troston Farm Lane Great Livermere West Stree Micklemere Grimstone End Hunston Conver's Green Stowlangtoft Abbey Close Upper Town olton Stanton Norton Street Little Green Cattishall dmunds Elmswell Beyton © 2024 Microsoft Corpo © 2024 Microsoft Corpo © OpenStreetMap https://www.opens OpenStreetMap https://www.opens

Merrifields

Viewing & Further Information

Rowan Mason

01284 700700 rowan@merrifields.co.uk

Mark Kohler

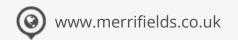
01284 700700 mark@merrifields.co.uk

REF: A0754 / 11.12.24

Merrifields for themselves and for the Vendors or Lessors of the property whose agents they are give notice that: i) The particulars are set out as a general outline only for the guidance of intending purchasers or lessors and do not constitute, nor constitute part of, an offer or contract; ii) All descriptions, references to conditions and necessary permissions for use and occupation and other details are given in good faith and are believed to be correct, but any intending purchasers or tenants should not rely on them as statements or representations of fact but must satisfy themselves by inspection or otherwise as to the correctness of each of them; iii) No person in the employment of Merrifields has any authority to make or give any representation or warranty whatsoever in relation to this property.







Merrifields Chartered Surveyors 63 Churchgate Street Bury St Edmunds, IP33 1RH